Fish in Rivers Factsheet

ERBD

Dargle River Catchment

Factsheet: 2018/1

The Dargle River catchment is located within the Eastern River Basin District and covers an area of approximately 128km². The Dargle River rises in the Wicklow mountains and flows in a north-easterly direction through a series of rapids and waterfalls before entering the sea at Bray, Co. Wicklow. This catchment's geology is mixed between granite, slate, shale and schist, with the land used mainly for agriculture. Significant urban activity is present towards the mouth at Bray. Portions of this

catchment's most southern and western headwaters are situated within the Wicklow Mountains Special Area of Conservation. The river is one of Ireland's best sea trout rivers and also gets a small run of salmon (grilse).

Seven sites were surveyed on the Dargle Catchment between the 7th and 10th of September 2018.



The Dargle River at Bahana Br., Co. Wicklow (site 3)



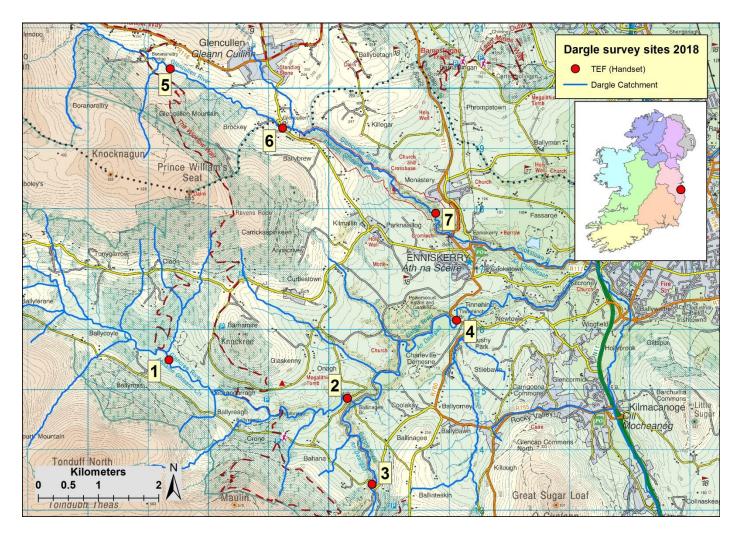


Fig 1. Map of Dargle Catchment survey sites, 2018

Site survey details, Dargle Catchment, 2018

No.	River	Site	Method	WFD	Date			
1	Glencree River	Ballyross NE_A	TEF (Handset)	-	10/09/2018			
2	Glencree River	Br. u/s Dargle R confl_A	TEF (Handset)	Yes	10/09/2018			
3	Dargle River	Bahana_B	TEF (Handset)	-	07/09/2018			
4	Dargle River	Tinnnahinch_A	TEF (Handset)	-	07/08/2018			
5	Glencullen River	d/s of Boranaraltry BrA	TEF (Handset)	-	10/09/2018			
6	Glencullen River	Glencullen BrA	TEF (Handset)	-	10/09/2018			
7	Glencullen River	Knocksink Woods_A	TEF (Handset)	-	07/09/2018			
TEF (Ten-minute electrofishing)								



Minimum density estimates (no. fish/m²), Dargle catchment 2018 (previous results are shown where applicable)

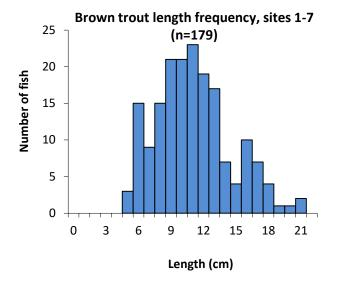
Site no.	1	2			3	
Species	2018	2009	2012	2017	2018	2018
Brown trout	0.333	0.094	0.092	0.106	0.235	0.313
0+ Brown trout	0.051	0.064	0.035	0.053	0.063	0.111
1+ & older Brown trout	0.282	0.029	0.057	0.053	0.172	0.202
European eel	-	0.003	0.002	-	-	-
Salmon	-	0.061	0.020	0.021	0.031	-
0+ Salmon	-	0.035	0.005	0.000	0.019	-
1+ & older Salmon	-	0.026	0.015	0.021	0.013	-
Stone loach	-	0.003	-	0.007	0.006	-
All Fish	0.333	0.161	0.115	0.134	0.273	0.313
Site no.	4	5	6		7	
Species	2018	2018	2018	2017	2018	
Brown trout	0.227	0.107	0.243	0.439	0.217	
0+ Brown trout	0.021	0.031	0.000	0.038	0.029	
1+ & older Brown trout	0.206	0.076	0.243	0.401	0.188	
European eel	-	-	-	-	0.012	
Salmon	0.063	-	-	-	0.033	
0+ Salmon	0.007	-	-	-	0.033	
1+ & older Salmon	0.056	-	-	-	-	
Stone loach	-	-	-	-	-	
All Fish	0.290	0.107	0.243	0.439	0.261	

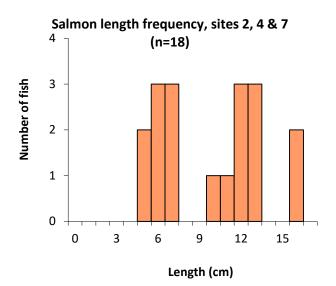
Salmonid age class structure Dargle Catchment 2018

Species	Site	% of catch			
species	No.	0+	1+	2+	3+
Brown trout	1	19	58	23	-
	2	30	32	27	11
	3	37	43	20	-
	4	10	10	58	23
	5	33	50	17	-
	6	-	59	18	24
	7	15	42	35	8
Salmon	2	60	40	-	-
	4	11	-	67	22
	7	100	-	-	-

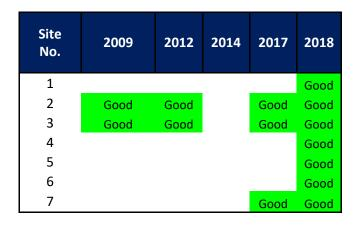


Dargle Catchment





Fish ecological status, Dargle Catchment, 2018



Summary

Four fish species were recorded at seven sites surveyed on the Dargle River Catchment in 2018. Brown trout was the most abundant species captured and ranged in length from 5.6 to 21.8cm. Salmon were recorded at three out of seven sites surveyed. Four age classes for both brown trout and salmon 0+, 1+, 2+ and 3+ were present. European eel was recorded at one site (Site 7). Stone loach were also present.

All sites were assigned a fish ecological status of Good.

Inland Fisheries Ireland: 3044 Lake Drive, Citywest Business Campus, Dublin, D24 Y265, Ireland

CITATION: Matson, R., Delanty, K., Gordon, P., O'Briain, R., McCarthy, E., Cierpal, D., Connor, L., Corcoran, W., Coyne, J., McLoone, P., Morrisey-McCaffrey, E., Brett, T., Gavin, A and Kelly, F.L., (2019) Sampling Fish in Rivers 2018 - Dargle, Factsheet No. 1. National Research Survey Programme. Inland Fisheries Ireland.

The report includes Ordnance Survey Ireland data reproduced under OSI Copyright Permit No. MP 007508. Unauthorised reproduction infringes Ordnance Survey Ireland and Government of Ireland copyright. © Ordnance Survey Ireland, 2019.

